The HUGHES HISTORIC RALLY

13TH APRIL 2024







An HRCR CLUBMANS Rallying Championship Event

Road Book and Tests

Supported by



and







Master Schedule

Control or Te	est	Grid Reference 179579	The Polo Club Sports Ground Depart to RSA	Route Card Issue	Hand In Time Card	Standard Time Car 0 08:00 08:55
RSA		191582 NE	Stour Valley			09:00
EORA		226678				09:44
RSB			Cancelled			
EORB		014/004/000	Cancelled			40.00
COFFEE HALT		SW 334 666	NAAFI Café			10:00
MANSTON AM TESTS		W 340663 S	Manston			10:25
RSC		340662NNE	Garlinge			
EORC		W 310659				10.15
PETROL HALT INTO LUNCH HALT		VARIOUS	Daymaint Ebbaffact		,	12:15 12:30
MANSTON F		336622 W 34006635 S	Baypoint, Ebbsfleet Manston			13:45
RS D	INI IESIS	MANSTON	Manston			13.43
EORD		MANSTON	Manston Exit	•		
RSE		273647 S	Ash		~	15:16
EORE		SE 226503 NW	ASII			13.10
RSF		2074860 S	Henbury	✓		15:37
EORF		NW 215434	Tionibary	•		10.01
TEA HALT		215432	Folkestone Garden Centre			15:52
RSG		215432 NNE	Acrise			16:02
EORG		W 172488				
RSH		175487 E	Bridge			16:40
EORH		17454875 E	S	/		
FINISH		179579	The Polo Club Sports Ground	•	/	17:30
					•	
MAIN ROAD BOOK ABBREVIATIONS						
СВ			MR	Map Reference		
CC	Card Collection		MTC	Main Time control		
CRO	Coloured Roads Only		NAM	Not as Map		
EOR	End of Regularity		PC	Passage Control		
G D	Green Dot		POW	Place of Worship		
G R	Grid Reference		QZ	Quiet Zone		
GS	Grid Square		R	Right		
G W	Give Way		RD	Red Dot/Diamond		
ITC	Intermediate Time Control		RS	Regularity Start		
Jnc	Junction		SH	Spot Height		
L	Left		SO	Straight On		
LC	Level Crossing Long Way Round		SP	Signpost		
LWR	Long way R	ouria	WUW	Will use Whit	tes	
			X	Cross		

IMPORTANT INFORMATION

Welcome to The Hughes Historic Rally 2024. We hope you have an enjoyable day.

At the end of the event please hand in your Damage Declaration and Feedback sheets. The latter will help us in the future planning of our events. If for any reason you do not finish, please e-mail the forms to the Secretary of the Meeting.

There are many horse stables and riding schools in this part of the county. We have cooperated with them to ensure that we minimise any inconvenience to the horses and their riders, as well as yourselves. A flyer issued by The British Horse Society was included in your Final Instructions. Please adhere to their guide as much as is possible. Similarly, this is a major cycling area, both on and off-road, and a popular area for walkers too. Please treat them all in the same way.


Because of the high density of dwellings in this part of the county we have arranged link sections between some Regularities. These will not be timed as such, but please keep as close to your time based on the Master Schedule on page 2. This will allow us to maximise the time available at Manston and the surrounding lanes. If you do fall behind time, please try to return to your due time within the various refreshment halts.

We have issued you with vouchers for you to hand in at the refreshment halts.

AND GENERALLY, REMEMBER - DRIVE WITH RESPECT.

Most of all – enjoy yourselves.

Thank you – The organising Team.



Link from MTC 1 to Start of Regularity A

The Polo Sports Ground has several other sporting sections and there are likely to be many cars coming and going at the same time as our start. To inconvenience those people as little as possible, and avoid congestion, we have allowed 8 minutes to travel to the Start of Regularity A which is 0.85 miles away.

You will be released from MTC 1 at one minute intervals. Please proceed with care to the main road – max speed 5 mph.

Turn left onto A257.

In 0.58 miles turn left.

The start of Regularity A is 0.28 miles along this road.

Regularity A - Stour Valley

This will be included in your Route Card handout at 08:00 plus your start number on Saturday morning.

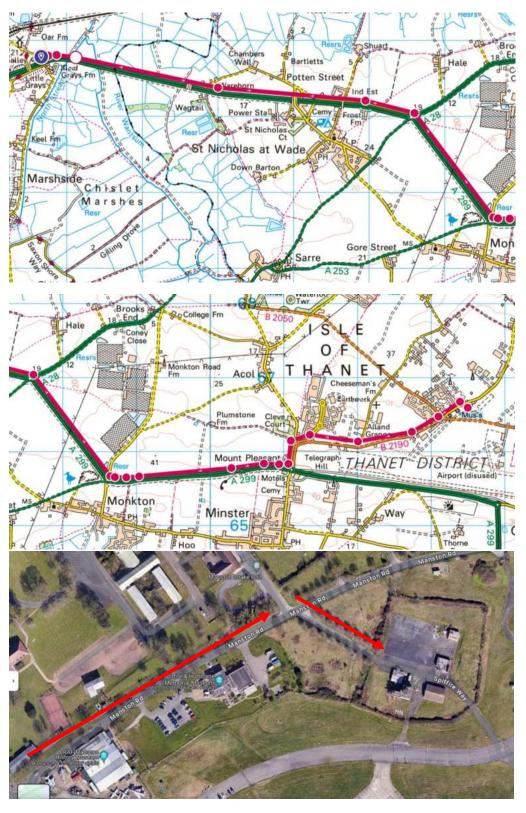


Note - pages 5 and 6 are omitted from this document.

Link Regularity A to Coffee - 7.58 miles

We have allowed 15 minutes for a break here. Please try to make up as much of any dropped time as you can.

This is an opportunity for you to have a comfort break and a complimentary drink from our table.



Link to Manston Morning Tests - 0.98 miles

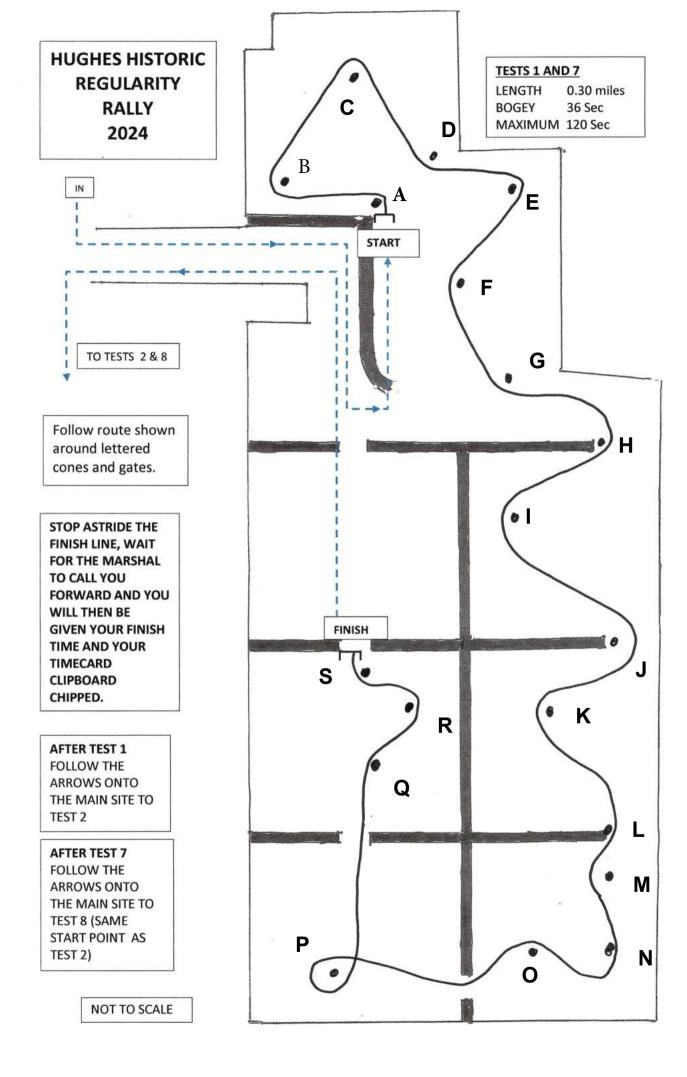


Manston Morning Tests



Move between Tests as quickly as you can to ensure the time schedule is adhered to.

Please drive at a sensible speed when travelling between competitive sections. Remember, there are other cars moving from Test to Test around the whole airfield, and you will encounter two-way traffic in some areas.



TEST 2

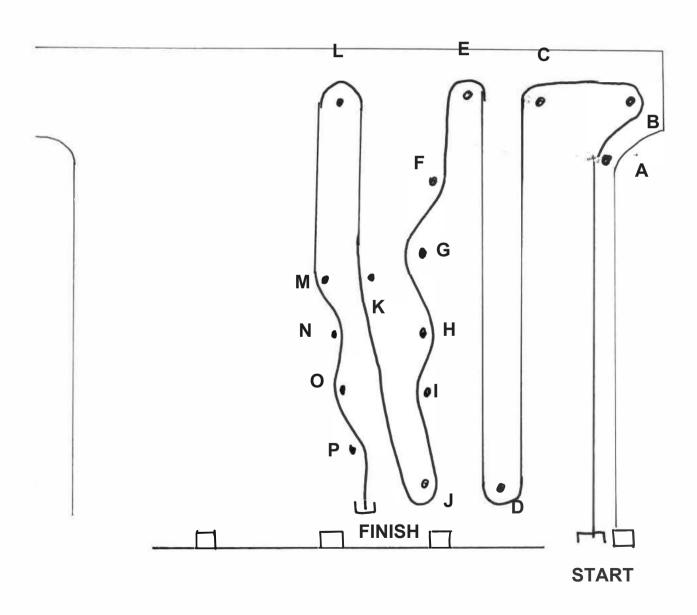
LENGTH 0.30 miles BOGEY 36 Sec MAXIMUM 120 Sec

NOT TO SCALE

Follow route shown around lettered cones and gates.

STOP ASTRIDE THE FINISH LINE, WAIT FOR THE MARSHAL TO CALL YOU FORWARD AND YOU WILL THEN BE GIVEN YOUR FINISH TIME AND YOUR TIME CARD CLIPBOARD CHIPPED.

AFTER THE TEST TURN RIGHT TO TEST 3



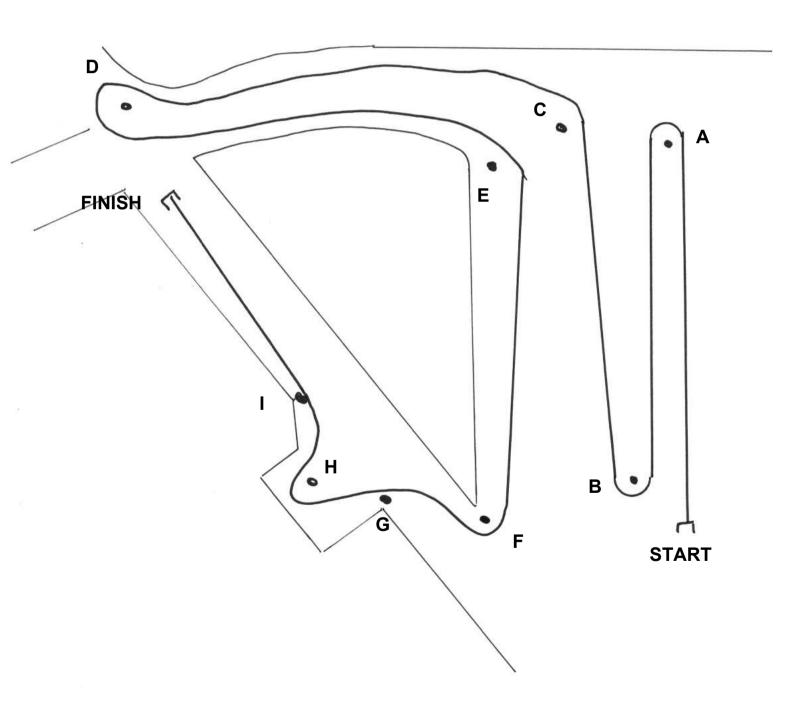
TEST 3

LENGTH 0.60 miles BOGEY 72 Sec MAXIMUM 120 Sec Follow route shown around lettered cones.

STOP ASTRIDE THE FINISH LINE, WAIT FOR THE MARSHAL TO CALL YOU FORWARD AND YOU WILL THEN BE GIVEN YOUR FINISH TIME AND YOUR TIME CARD CLIPBOARD CHIPPED.

NOT TO SCALE

AFTER THE TEST TURN LEFT TO THE NEXT ONE.



TEST 4

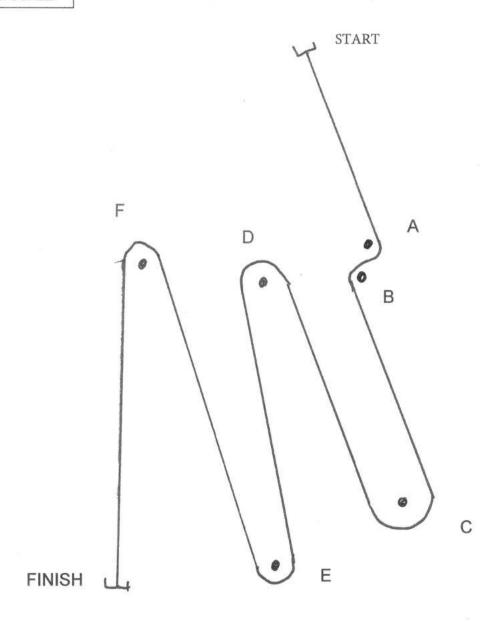
LENGTH 0.55 miles BOGEY 66 Sec MAXIMUM 180 Sec

NOT TO SCALE

Follow route shown around lettered cones.

STOP ASTRIDE THE FINISH LINE, WAIT FOR THE MARSHAL TO CALL YOU FORWARD AND YOU WILL THEN BE GIVEN YOUR FINISH TIME AND YOUR TIME CARD CLIPBOARD CHIPPED.

AFTER THE TEST TURN RIGHT TO THE NEXT ONE.



TEST 5

LENGTH 0. BOGEY 1

0.94 miles 115 Sec 180 Sec

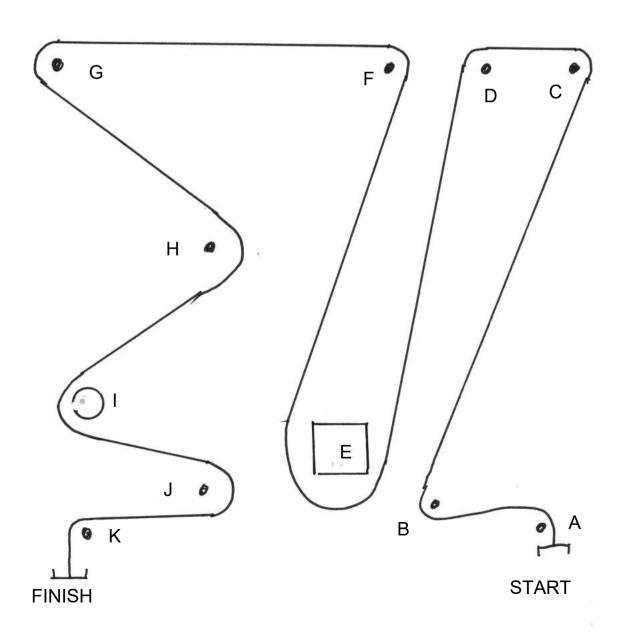
MAXIMUM 180 S

NOT TO SCALE

Follow route shown around lettered cones.

STOP ASTRIDE THE FINISH LINE, WAIT FOR THE MARSHAL TO CALL YOU FORWARD AND YOU WILL THEN BE GIVEN YOUR FINISH TIME AND YOUR TIME CARD CLIPBOARD CHIPPED.

AFTER THE TEST TURN RIGHT TO TEST 5A



TEST 5A

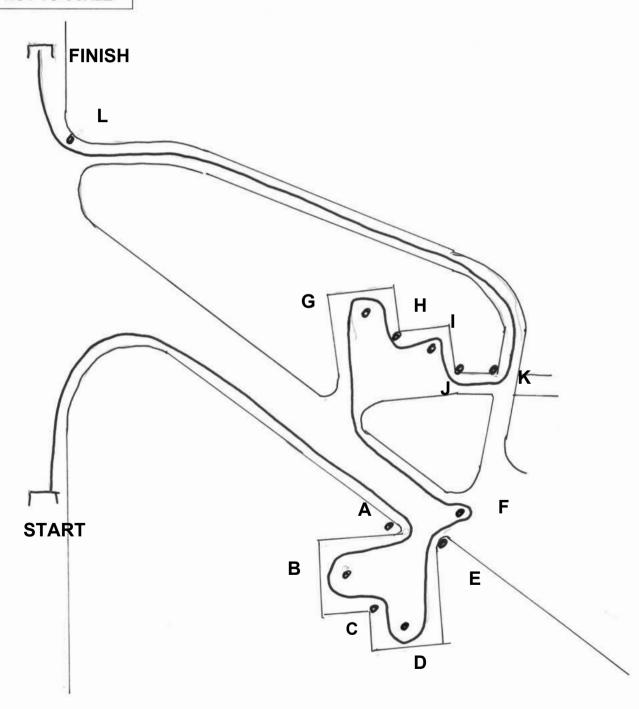
LENGTH 0.55 miles BOGEY 66 Sec MAXIMUM 190 Sec

NOT TO SCALE

Follow route shown around lettered cones.

STOP ASTRIDE THE FINISH LINE, WAIT FOR THE MARSHAL TO CALL YOU FORWARD AND YOU WILL THEN BE GIVEN YOUR FINISH TIME AND YOUR TIME CARD CLIPBOARD CHIPPED.

AFTER THE TEST CARRY ON FORWARDS TO TEST 6.



TEST 6_

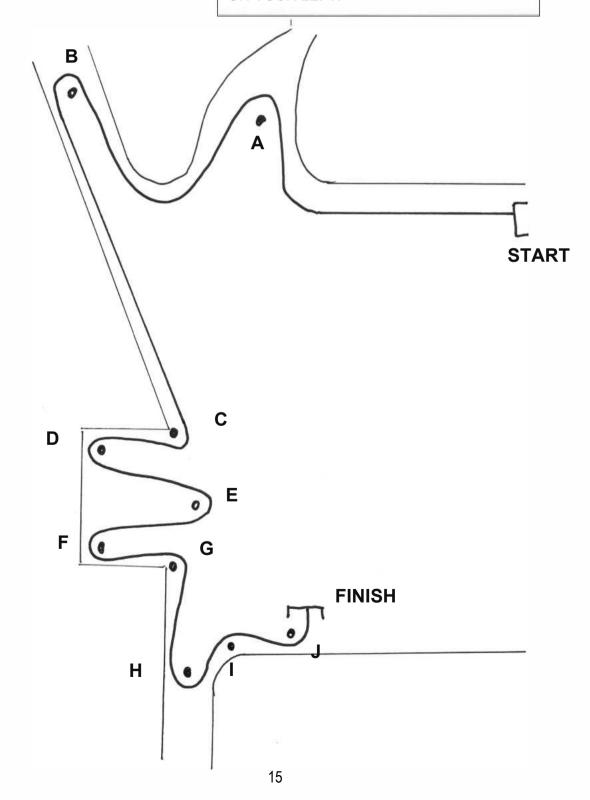
LENGTH 0.53 miles BOGEY 64 Sec MAXIMUM 180 Sec

NOT TO SCALE

Follow route shown around lettered cones.

STOP ASTRIDE THE FINISH LINE, WAIT FOR THE MARSHAL TO CALL YOU FORWARD AND YOU WILL THEN BE GIVEN YOUR FINISH TIME AND YOUR TIME CARD CLIPBOARD CHIPPED.

AFTER THE TEST FOLLOW THE ARROWS DOWN THE CENTRE OF THE RUNWAY TO THE EXIT GATE. CARE! ONCOMING TRAFFIC BETWEEN TESTS ON YOUR LEFT.



Regularity C - Garlinge

This will be included in your Route Card handout at 08:00 plus your start number on Saturday morning.

PREPARE YOUR CAR IN GOOD





& ONLY CARRY WHAT

TOU NEED ...

99



'A yellow plastic box marked "Sugar".'

AND DON'T HIDE ESSENTIALS!

16

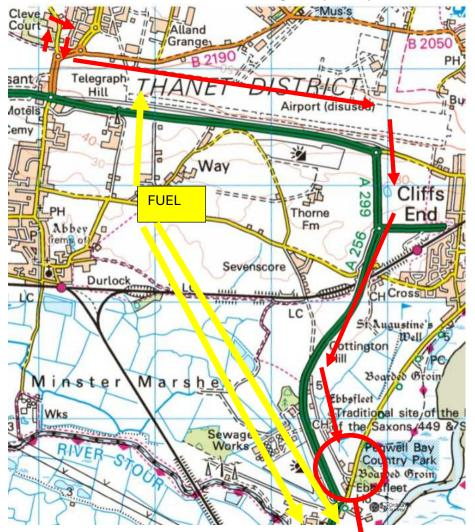
Link to Fuel Halt and Lunch - 4.36 miles

Fuel is available at 3 different filling stations on the route to and from lunch. Please take advantage of these and ensure that you arrive at Manston at your allotted time ready to start the afternoon tests and Regularity.

Hand in your Timecard at the Collection Point at the lunch halt.

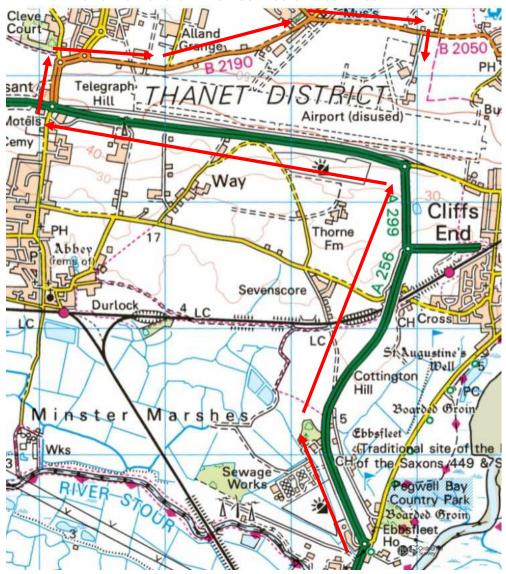
We have allowed 1 hour for your lunch break. Please make up any dropped time as you can to keep on schedule.

You will be handed the route card for Regularity D as you leave the lunch halt.



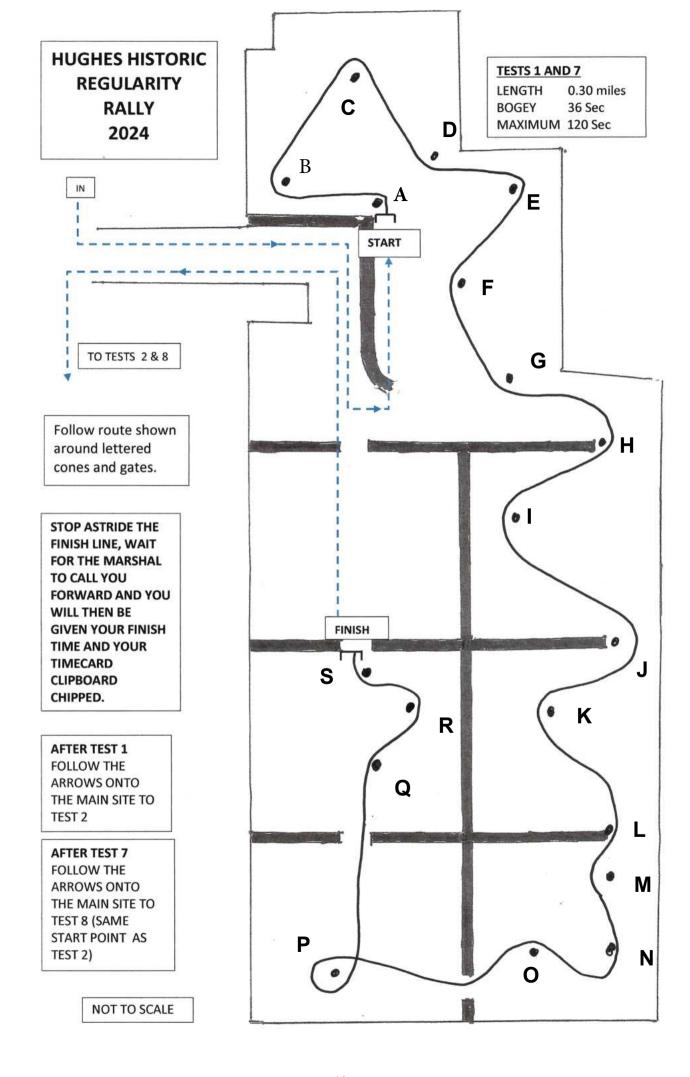


Link from Lunch to Manston Afternoon Tests - 6.03 Miles



Manston Afternoon Tests





TEST 8

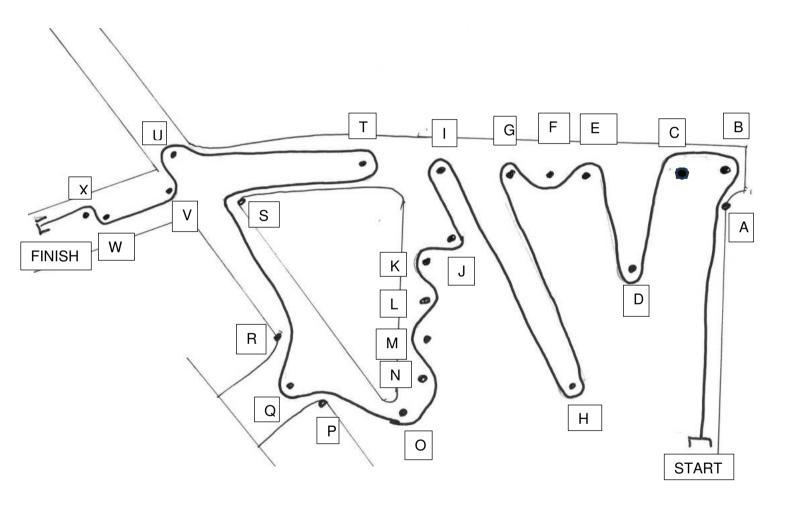
LENGTH 0.8miles BOGEY 96 Sec MAXIMUM 180 Sec

NOT TO SCALE

Follow route shown around lettered cones.

STOP ASTRIDE THE FINISH LINE, WAIT FOR THE MARSHAL TO CALL YOU FORWARD AND YOU WILL THEN BE GIVEN YOUR FINISH TIME AND YOUR TIME CARD CLIPBOARD CHIPPED.

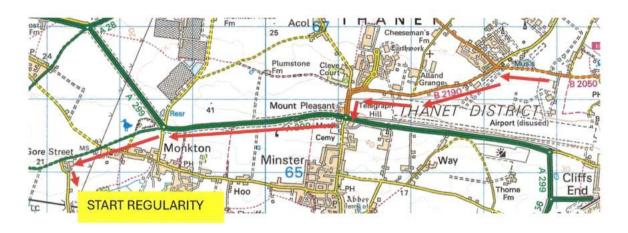
AFTER THE TEST GO STRAIGHT AHEAD TO THE START OF REGULARITY D.



Regularity D - Manston

This will be included in your Route Card handout at 08:00 plus your start number on Saturday morning.

Link to Regularity E - 4.84 miles





Regularity E - Ash

CRO

Start @ 273647 S

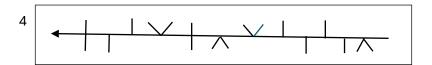
Go via the following statements in number order

- 6 Then exit S, exit W, 2GD, over
- 2 Cross 257

5 Then 75

- 8 Then 94
- 3 Then 6, 16, Onionbeds, 23, 41
- 1 7GD before 9

7 Then 3 pink diamonds



Reg E Average Speeds

Start @ 20mph for 1.91 miles

Then 20mph

0.05 after TC E1change to 23mph for 3.62 miles

Reduce by 3mph to TC E3

Increase by 4mph for 2.06 miles

Reduce by 4mph to end of Regularity.

Link to Regularity F – 2.75 miles



Please note -

- 1 The second roundabout shows as a T-junction on your OS paper maps.
- 2 The road after the cross-roads S of "Gravel Castle" is one way.
- 3 Care at the junction just North of the grid line number "49".

Regularity F - Henbury

CRO

Start @ 20754860 S

Plot the following

A @ 21204755


B @ 21454675

C @ 19054500 D @ 18974430

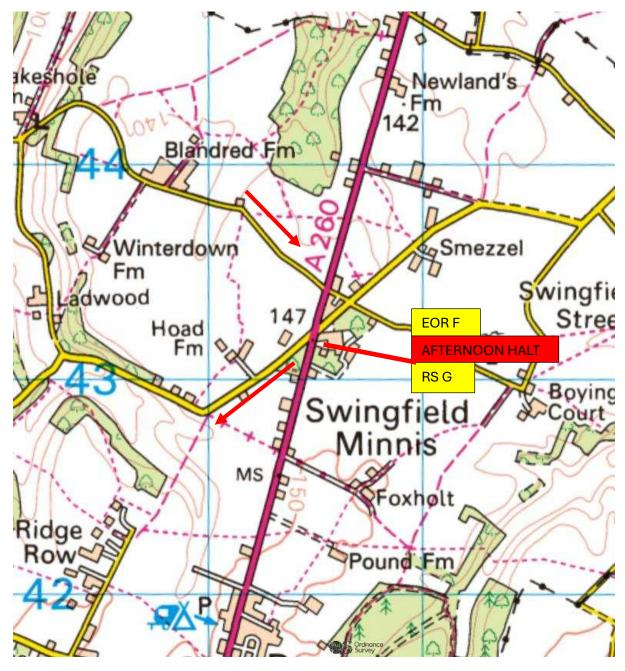
E@ 19304385

F@ 20354310

Further Instructions will be issued at the start of this Regularity.



Afternoon Halt - Folkestone Garden Centre



Collect the Route Card for Regularity G when you arrive at the afternoon halt.

A time allowance of 15 minutes here. Please try to make up as much of any dropped time as you can.

There are toilet facilities and a café in the main building. This is an opportunity for you to have a comfort break and grab a complimentary drink from our own table.

We thank one of our competitors for allowing us to use this venue. Please respect it.

Regularity G

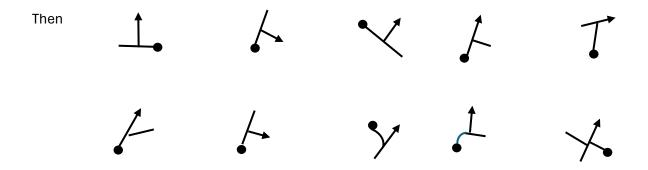
CRO

To be included in Route Card handout.

Note; The exit from the Garden Centre is onto a busy A road. We have allowed an extra 1 minute to enable you to cross this road safely.

Start @ 215432 NNE

Proceed only via-147, 139, o, u, +, 148,



To End of Regularity @ 17254875

Reg G Average Speeds

Start @ 25mph

0.17 miles after TC G1 reduce by 5mph for 2.22 miles

Then 26mph for 2.80 miles

Reduce to 20mph to end of Regularity

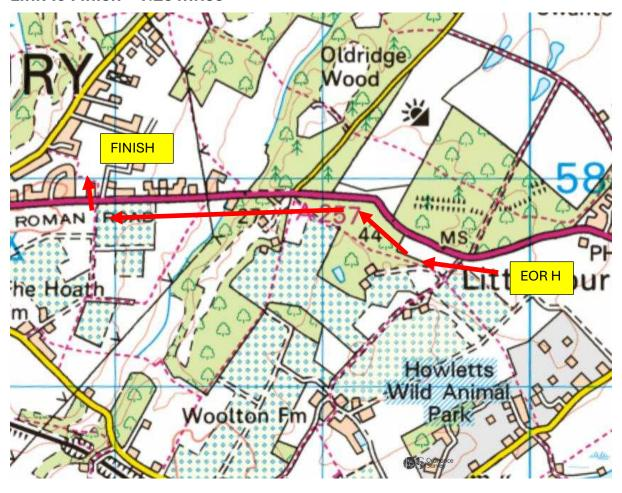
At the end of Regularity G proceed 200 metres and park in the area on the right in readiness for Regularity H. You will be issued with the Route Card as you depart.

Regularity H

You will be handed the Route Card for this Regularity as you depart this Regularity Start.

HAVE YOUR CAR CHECKED OVER FIRST ... 'Looks like a leak.'

Link to Finish - 1.25 miles



The End of Regularity H is in the large layby on the left.

Proceed to the finish, and park as directed by a marshal.

Go into Rally Headquarters and hand in your timecard and Damage Declaration (remembering to complete and sign it first).

We hope you have enjoyed our rally, and it is now time for you to have a drink and eat your supper whilst our results team do their thing.

The presentation will take place as soon as the results are declared Final.

After that, we wish you a safe journey home.